



#### **SPRING MIGRATION SITES**

1116

\*/2 min

Note vernal pool locations and protect from impacts Consider adding parking to support spring amphibian programs Consider underground migration tunnels as additional protection

## **BRECKSVILLE RESERVATION** PARK PLAN **SEPTEMBER 2024**



- Land Protection
- Proposed Improvement Site
- CM All Purpose Trail
- Other Paved Trail
- Buckeve Trail \_\_\_\_
- Other Trails

Water

- Conserved; No Public Access Wetland Enhancement Project Area
- Wetland **CUYAHOGA VALLEY NATIONAL PARK** AT STATION RD

#### PLATEAU PICNIC AREA

- Interpret history of the site
- Repair steps near shelter, potentially in partnership with the Buckeye Trail Association

# SAGAMORE HILLS TOWNSHIP

#### OAK GROVE PICNIC AREA

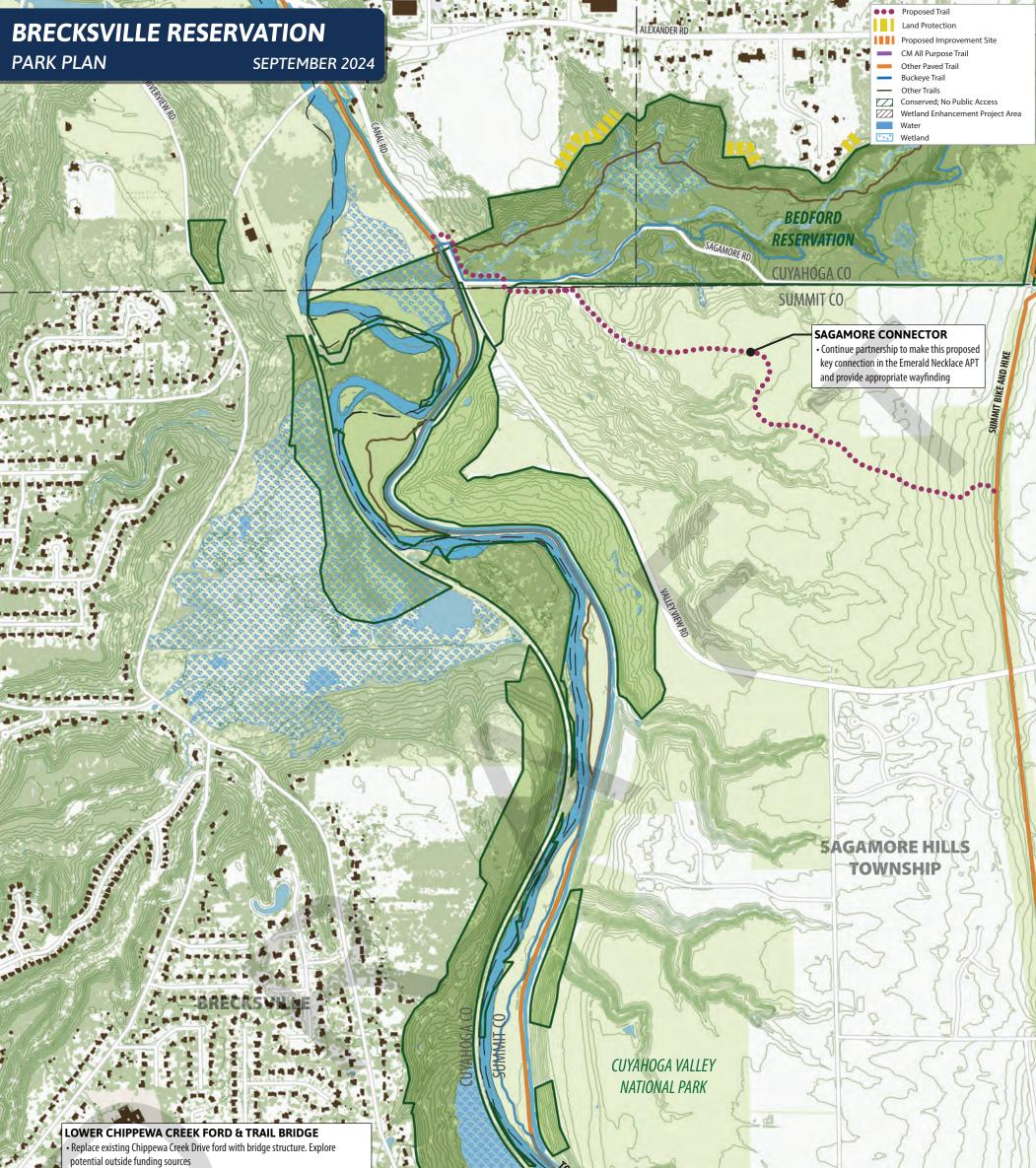
Consider flush restrooms and enclosure of portions of the shelter to expand seasonal use

### **OTTAWA POINT RESERVED PICNIC AREA**

- Upgrade stairs in area
- Continue to operate popular Backcountry Campsites along the Buckeye Trail TOWPATH TRAIL SUMMIT CO

UYAHOGA CO

CUYAHOGA VALLEY NATIONAL PARK



• Evaluate erosion and sedimentation issues at trail bridge; consider replacement or

combination with vehicular bridge. Explore potential outside funding sources

CHIPPEWA RD

#### STATION ROAD AREA

PATH TRAIL

 Partner with Cuyahoga Valley National Park (CVNP); review proposed engineering drawings for improved bike and pedestrian links
Improve Buckeye Trail stream crossing; reroute off road if possible

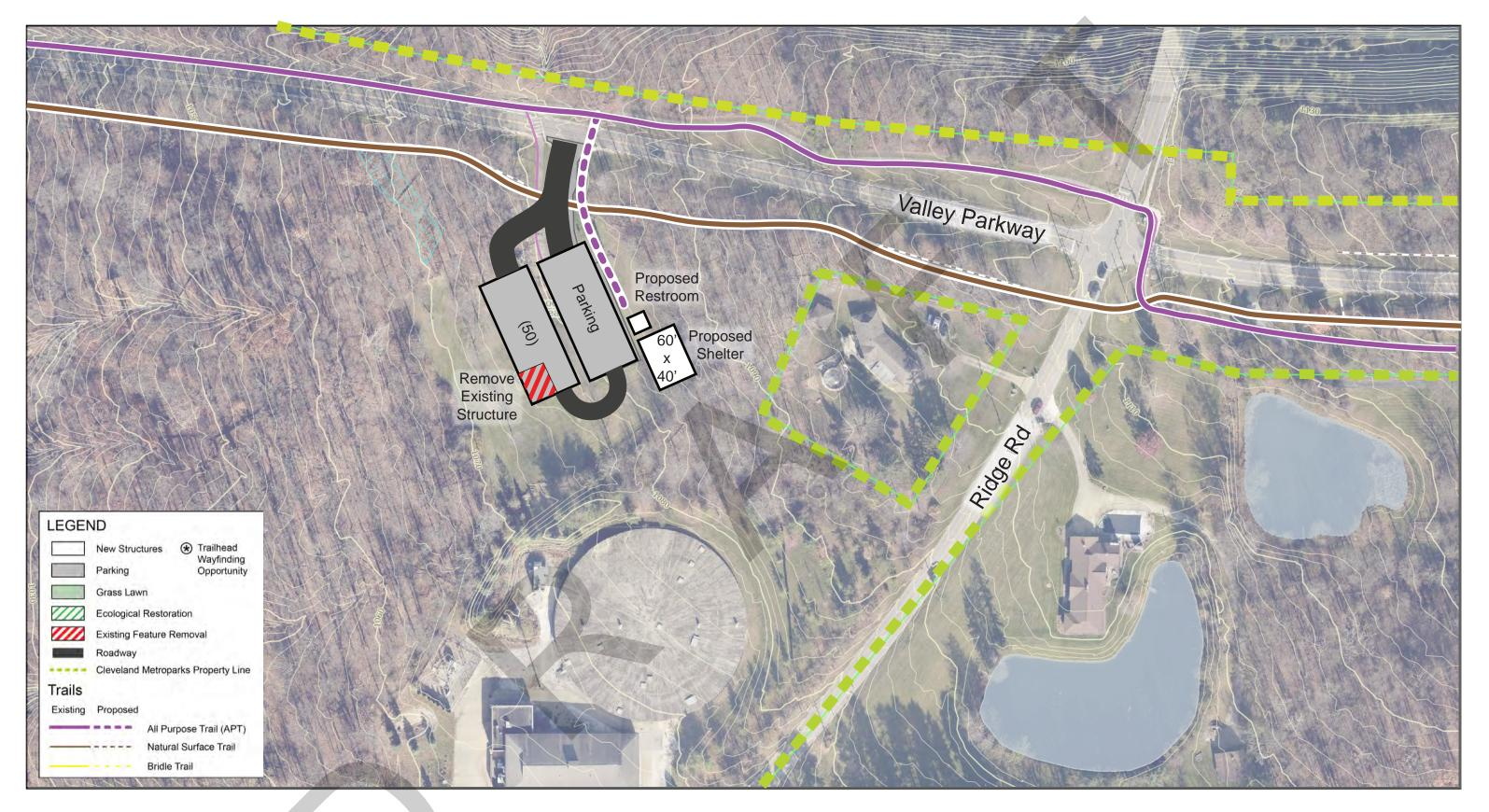
0

#### CUYAHOGA RIVER CORRIDOR / CVNP • Continue to partner with CVNP and TNC to manage invasive species in floodplain

1,000


2,000 ft

4



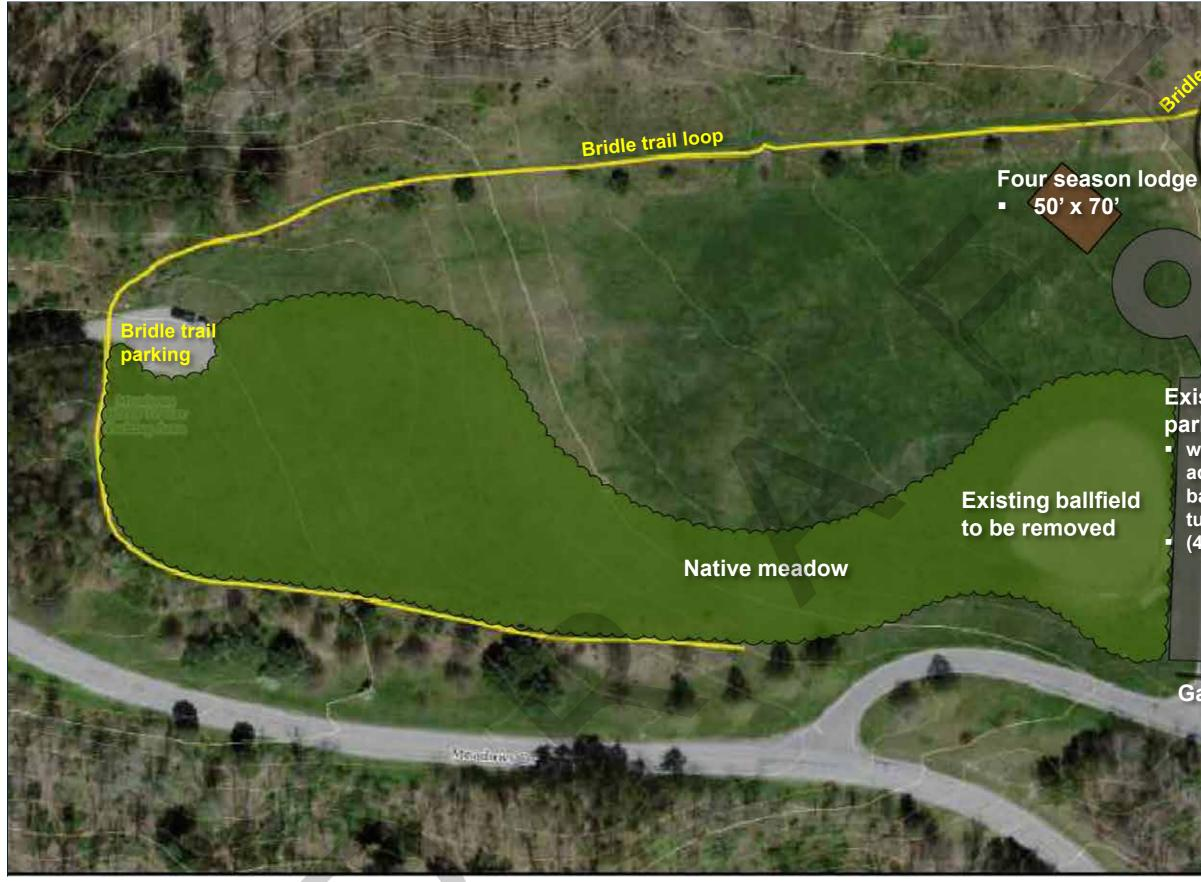
# Stuhr Woods Picnic Area

Brecksville Reservation - 1" = 100'





NORTH



Proposed Meadows Picnic Area

DRAFT

0

Restroom

Existing parking • with additional bays, and a turnaround • (45) stalls

Existing open shelter

Trail connection to parking

Gate

