

#### LEDGE LAKE, POOL, AND SHELTERS

NORTH

Consider additional land protection within Johnson's catchment area
 Redesign to improve vehicular circulation and reduce conflicts with pool users. Identify opportunities to expand year round use
 Remove least used shelter and reforest area

#### WORDEN'S LEDGES

 Concern about overuse and damage - consider when scheduling any area promotion
 Improve trails

LED.

#### **BOATHOUSE (SEE AREA PLAN)**

• Re-evaluate use of building and site with full list of desired features and program needs. Consider alternative sites or a new structure with upper deck / shelter (long term)

Make structure more welcoming and improve visitors' ability to connect
 with water

Provide guest bathrooms and changing areas
Enhance paddle access and add accessible launch

BROOKLYN EXCHANGE CABIN • Repair road

1,000 1,500

500

0

2,000 ft

2

#### STATE ROAD TRAIL ACCESS

NORTH

• East side, south of bridge now bicycles and pedestrians only. Add boulders and maintain 10-12' wide surface in future Add crosswalk striping at State Road to meet All Purpose Trail

**STABLES / MIRROR VALLEY** 

• Remove bootleg trail leading to Ledges area

• Protect high-quality water resources of Mirror Valley utilizing strategies

• Work with Ohio Department of Natural Resources to stock with Brook Trout

BELLUS RD

such as stormwater mitigation on the north side of Bellus Road

Continue use as hub for resource management equipment storage

# **HINCKLEY RESERVATION**

## PARK PLAN

EAST BRANCH ROCKY RIVER - EAST OF HINCKLEY

• Protect the East Branch floodplain and provide habitat for aquatic wildlife

• Pursue connections to Brecksville and potential trail connections parallel to

· Consider regional trail connections (bike/hike/bridle) - south (Allardale/-

Medina County) through utility easement; potential structure to cross I-271

and north (Valley Parkway) via utility easement and Oviatt Road

### **SEPTEMBER 2024**

- ••• Proposed Trail Land Protection Proposed Improvement Site CM All Purpose Trail
  - Other Paved Trail
  - Buckeye Trail Other Trails
    - Conserved; No Public Access
  - $\sim$ Wetland Enhancement Project Area

MEDINA LINE RC

EVERETT ROAD

2,000 ft

B

P

1,000 1,500

500

0

Water •••• Wetland

WHIPP'S LEDGES AND PICNIC AREA Continue current management

> **TOP O'LEDGES PICNIC AREA** Continue use for weekend campouts by permit

roadways

#### **EXISTING MANAGEMENT CENTER**

 Management center needs ADA restroom, staff lunchroom, and office space. Potential to add these functions an addition on south side. Existing building needs new roof and siding. Access drive should also be addressed • Restore material storage areas

HAWKINS RD

- Consider small trailhead parking area
- Evaluate land protection opportunities along Parker Road



#### Access and flooding issues present challenges; may be appropriate trail (bike/hike/bridle) link; explore rerouting Buckeye Trail through the area

 Adjacent additional land protection opportunities upstream along the East Branch

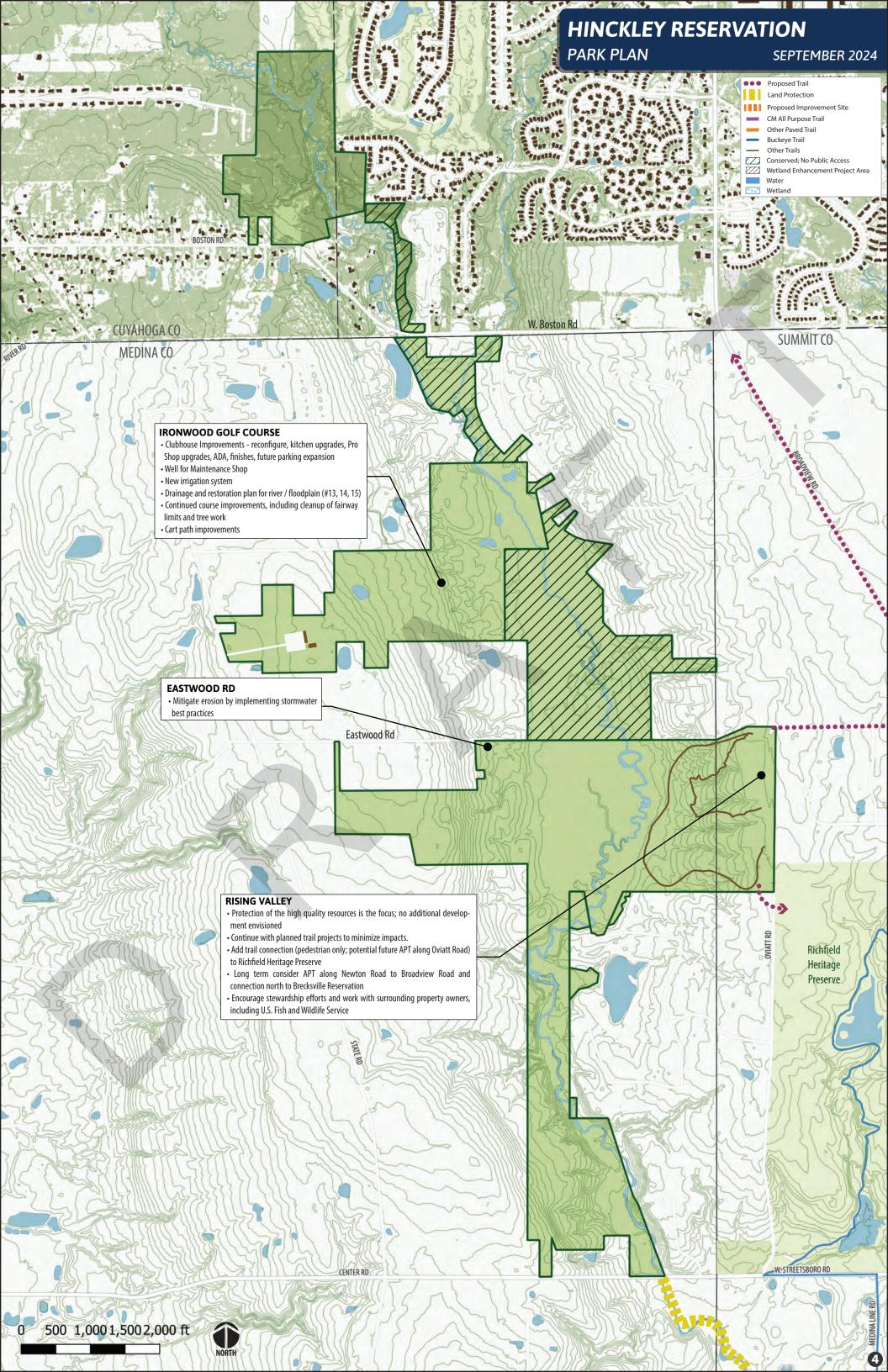
- Reduce mowed areas
- · Add horse trailer parking at bridle trail along Harter Road near Medina Line Road

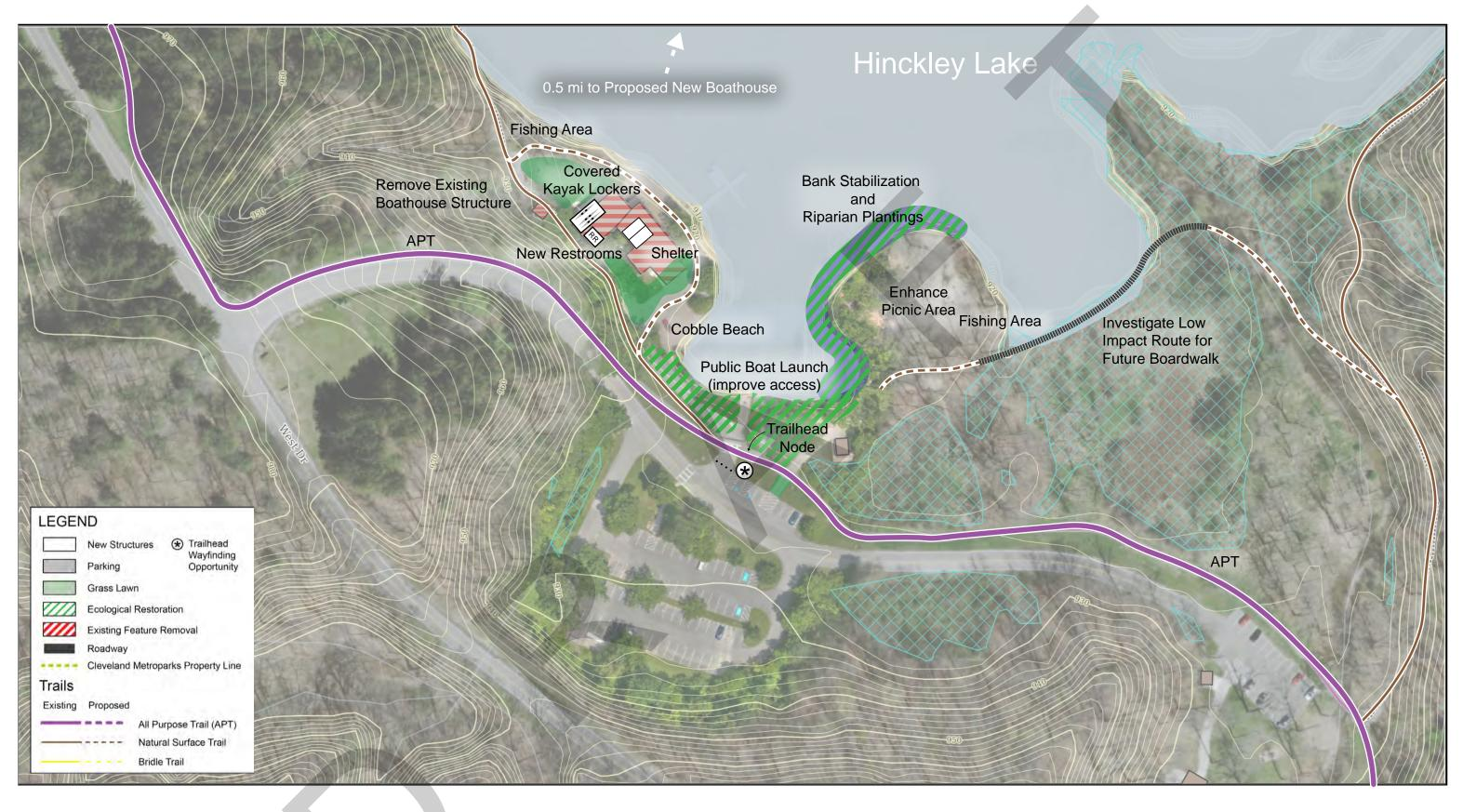
#### JUDGE'S LAKE

LEDGE RD

 Continue to manage former farm fields for grassland bird species Consider future trail link to Medina County Park District's North Allardale Park

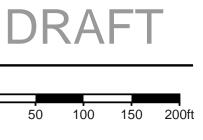
**Medina County Parks** 





## Hinckley Lake Existing Boathouse

Hinckley Reservation - 1" = 100'





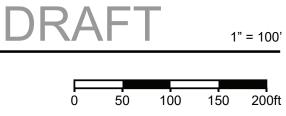


## **Proposed Future Hinckley Boathouse**

Waterfront Access Trail (paved) merges with existing Lake Loop Trail (natural surface)

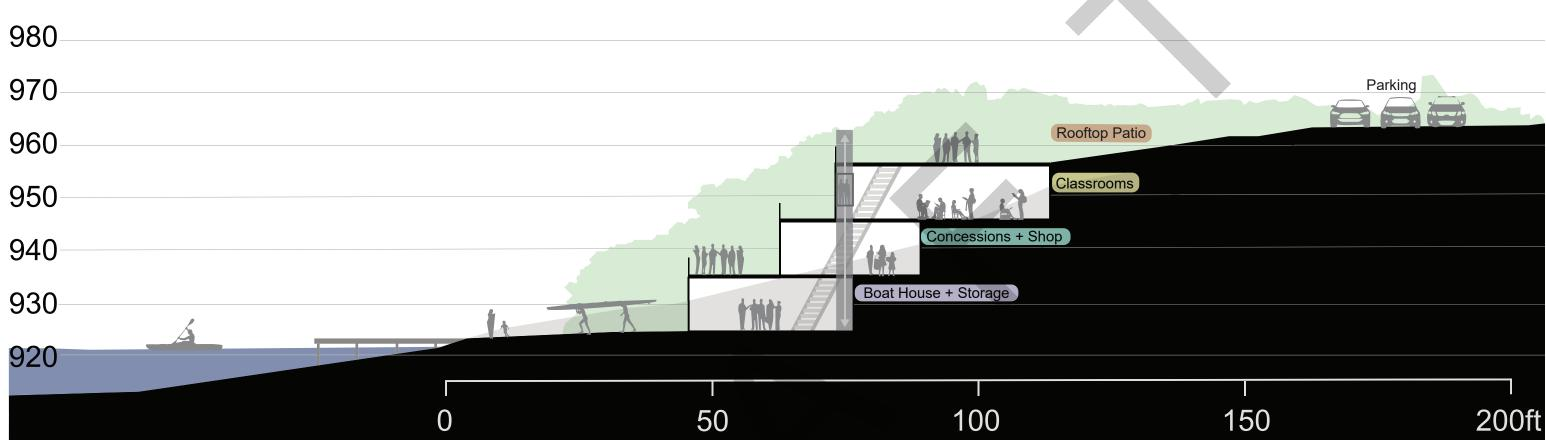
**Hinckley Reservation** 


0





# Multi-Story Boathouse Section Conceptual Diagram





\*Note: This graphic is conceptual and adjacent photograph is a character image, and are not direct representations of the proposed boathouse.